


Orienteering Event Safety Plan Pinewood Trailhead

Munds Park, Arizona




Event Director		Cell:
Cell Reception	Mostly good coverage surrounding the trailhead. Some interference caused by terrain features (hills, deeper drainages, etc.) Mostly 3-4 bars throughout the area.	
Emergency Medical Service	Ambulance Police Fire Search	911 (reception is generally good and reliable)
For Responders	Event Location - Registration Table	
	South of Flagstaff on I-17, e Travel ~1.9 miles east on Pinev then continue 0.2 miles on	wood Boulevard (paved),
Event Location (UTM)	12N 443429E 3866528N	
Location (Lat/Long)	34°56'22.80", -111°37'10.16" 34.939667°, -111.619489°	
Event Location (Directions)	 From Flagstaff: Travel south on I-17 18 miles to exit 322, the "Munds Park" exit. Turn east after exiting and travel ~1.9 miles on Pinewood Boulevard until the pavement ends, then continue 0.2 miles on the gravel FS240 to the Pinewood Trailhead. The trailhead is on the north side of the gravel forest service road. Look for the orange and white sandwich board(s). 	
Contacts		
Local Emergency Room Hospital	Flagstaff Medical Center Emergency Department (928) 773-2113 1200 N Beaver St, Flagstaff, AZ 86001	Approximately 22.6 miles Directions: see Attachment 1
Park Ranger	Coconino National Forest Supervisor's Office 1824 S. Thompson St., Flagstaff, AZ 86001 (928) 527-3600	
Sheriff Department	Coconino County Sheriff 928-774-4523 – non emergency 911 E. Sawmill Rd. Flagstaff, AZ 86001	
Fire Department	Flagstaff Fire Department (928) 213-2500 211 W Aspen Ave, Flagstaff, AZ 86001	



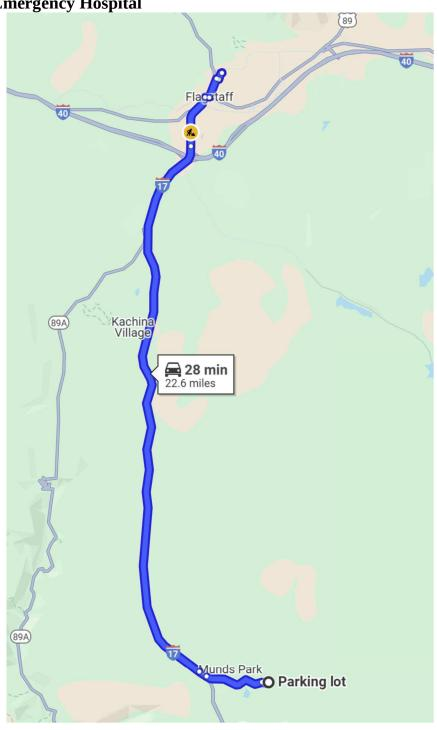
Orienteering Event Safety Plan

Pinewood Trailhead Munds Park, Arizona



Attachment 1


Map to Local Emergency Hospital



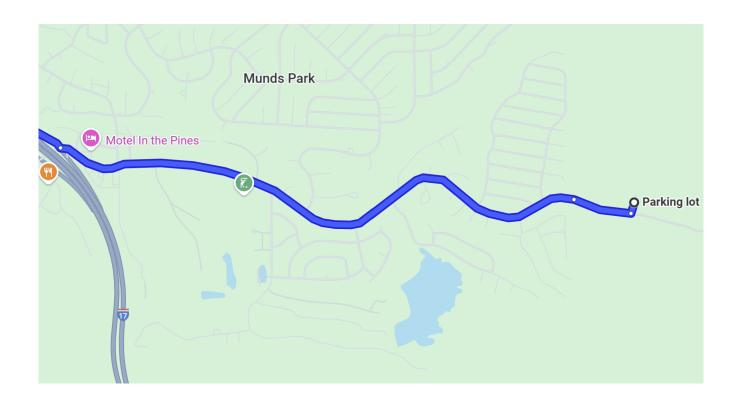


Orienteering Event Safety Plan

Pinewood Trailhead Munds Park, Arizona




Attachment 2 Closeup Map: Pinewood Trailhead to the I-17 Interchange



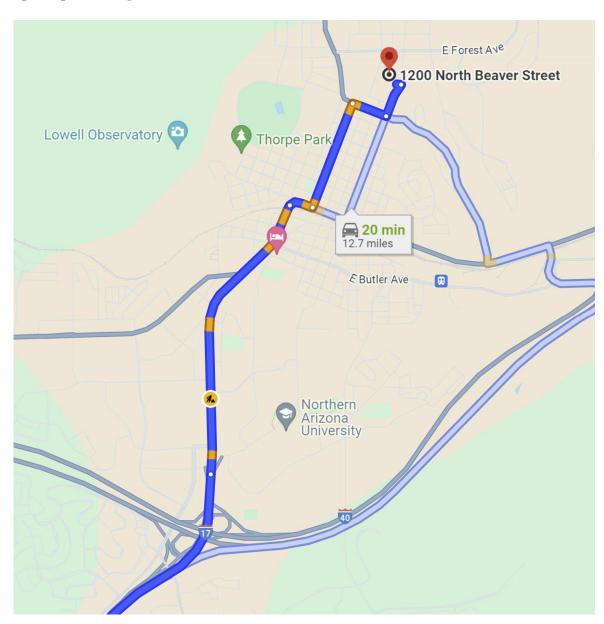


Orienteering Event Safety Plan

Pinewood Trailhead Munds Park, Arizona




Attachment 3 Closeup Map: In Flagstaff





Orienteering Event Safety Plan Pinewood Trailhead

Munds Park, Arizona



Attachment 4 Text Directions

Parking lot	★ Merge onto I-17 N
Munds Park, AZ 86336, USA	15 min (17.4 mi)
✓ Get on I-17 N from Pinewood Blvd	 Continue on S Milton Rd to your destination
6 min (2.4 mi)	9 min (2.8 mi)
↑ Head south on Forest Service Rd 20E	↑ Continue onto S Milton Rd
toward Forest Service Rd 240	1.7 mi
203 ft	↑ Continue onto Historic Rte 66/Rte 66
Turn right onto Forest Service Rd 240	0.1 mi
0.2 mi	← Turn left onto N Humphreys St
↑ Continue onto Pinewood Blvd	0.6 mi
1.9 mi —	Turn right onto W Columbus Ave
★ Turn right to merge onto I-17 N toward	351 ft
Flagstaff	← Turn left onto N Beaver St
0.3 mi	0.2 mi
	Turn right
	148 ft
	↑ Continue straight
	167 ft
	← Turn left
	62 ft
	→ Turn right
	Destination will be on the right
	82 ft
	Flagstaff Medical Ctr
	1200 N Beaver St, Flagstaff, AZ 86001, United States